



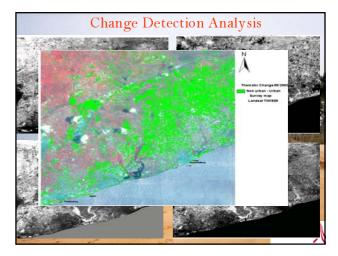


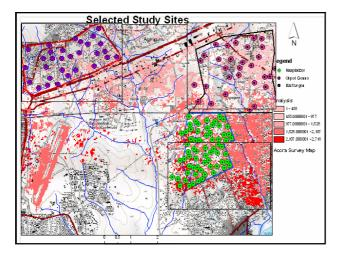


Image pre-processing Image Christian Charles and C
Integrating data sources
Formulate approaches and techniques to develop a strategy and build scenarios, to guide future growth and management Schematic Representation of Research Framework



















## CONCLUSION

Land is a crucial resource that needs to be utilised efficiently= long enduring consequences on the economic, social and cultural functionize of the direct Remote sensing and GIS integration provides an efficient way to monitor land-use changes
Public sensitisation, land reform and be menution to existing outdated land laws are suggested as weys to address the present problems identified.
Co-operation and collaboration between the

stakeholders (1-stop-shop)

