

## Archiving - Strategy 1998

- Create digital versions from original paperbased material
- Provide archived material through intranet and internet based interfaces and create a suitable organization for handling this
- Structure, arrange and create registers for both analogue and digital archives
- Depot storage and continuous deliveries to the archiving authority or depot storage within the National Land Survey

LANTMÄTERIET

# Volumes in archives

- ♦ 2,5 million dossiers
- ♦ 60 million documents
- ◆ 2 million big maps (over A4)
- 1 million big collared maps

LANTMÄTERIET

### What we do

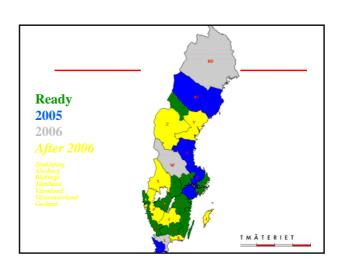
- Produce digital versions in black and white by scanning documents and books
- ♦ Scan all coloured maps.
- Arrange access via computer networks such as Internet. Minimum 99,9% of archive research via computer based archive access.
- ◆ Deposit analogue archives

LANTMÄTERIET


### Situation today

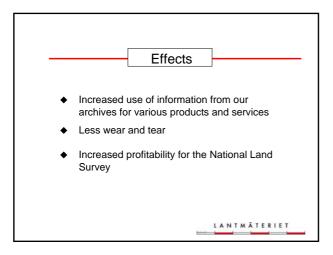
- Archives of 14 of 24 counties digitized. Work in another five counties in progress
- Digitizing of the central archives going on
- ◆ Archives of some municipalities are digitized
- ◆ Part of Royal archive digitized
- ♦ All cadastral archives in another two years

LANTMÄTERIET









Cadastral procedure activity at last digital!

Digital archives
Cadastral index map
Cadastral survey procedure
Real Property register

LANTMÄTERIET

# Supplying Both public and professional applications Archive Search - Professional application - contracted service Historical Maps - Public application – common gateway with marketing opportunities Property Search - Contracted service Cadastral index map