

TRENDS IN THE DEVELOPMENT OF SPATIAL DATA VISUALIZATION METHODS

Robert Olszewski



XXVII FIG CONGRESS

11-15 SEPTEMBER 2022


CONGRESS 2022 Warsaw, Poland



Volunteering for the future – Geospatial excellence for a better living









Saint-Bélec Slab (2,2 x 1,53 m)






The Seer Speaks ...

Yénillor morne tulinte l quettar tercáno nuruva Hlasta! Qyetes Hlírimain:





THE WORLD IS CHANGED







THE WORLD IS CHANGED









THE WORLD IS CHANGED



When the winds of change blow, some people build walls and others build windmills.





the earth were only a few feet in diameter, floating a few feet above a field somewhere, people would come from everywhere to marvel at it. People would walk around it marveling at its big pools of water, its little pools and the water flowing between the pools. People would marvel at the bumps on it, and the holes in it, and they would marvel at the very thin layer of gas surrounding it and the water suspended in the gas. The people would marvel at all the creatures walking around the surface of the ball, and in the water. The people would declare it precious because it was the only one and they would protect it so that it would not be hurt. The ball would be the greatest wonder known, and people would come to behold it, to be healed, to gain knowledge, to know beauty and wonder how it could be. People would love it, and defend it with their lives, because they would some how know that their lives. their own roundness, could be nothing without it. If the earth were only a few feet in diameter.

Author unknown

Special thanks to John McConnell, Founder of Earth Day, for this submission. January 2000





technology



3D IoT cloud AI&ML AR&VR big data data mining

what's the question?

How to obtain data?

How to process data to obtain spatial information and knowledge?

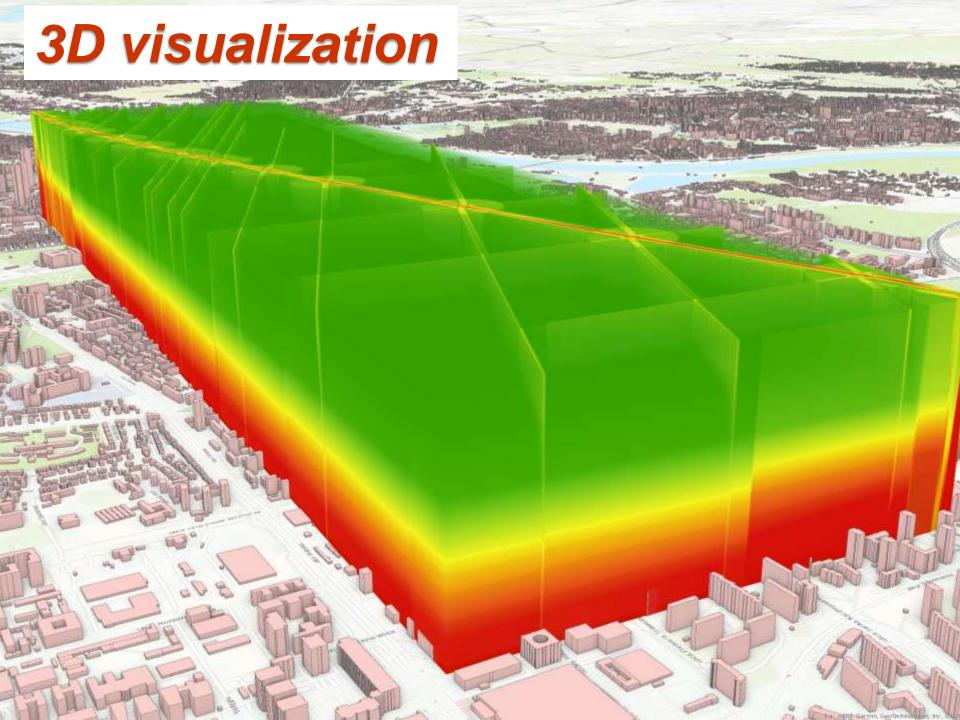


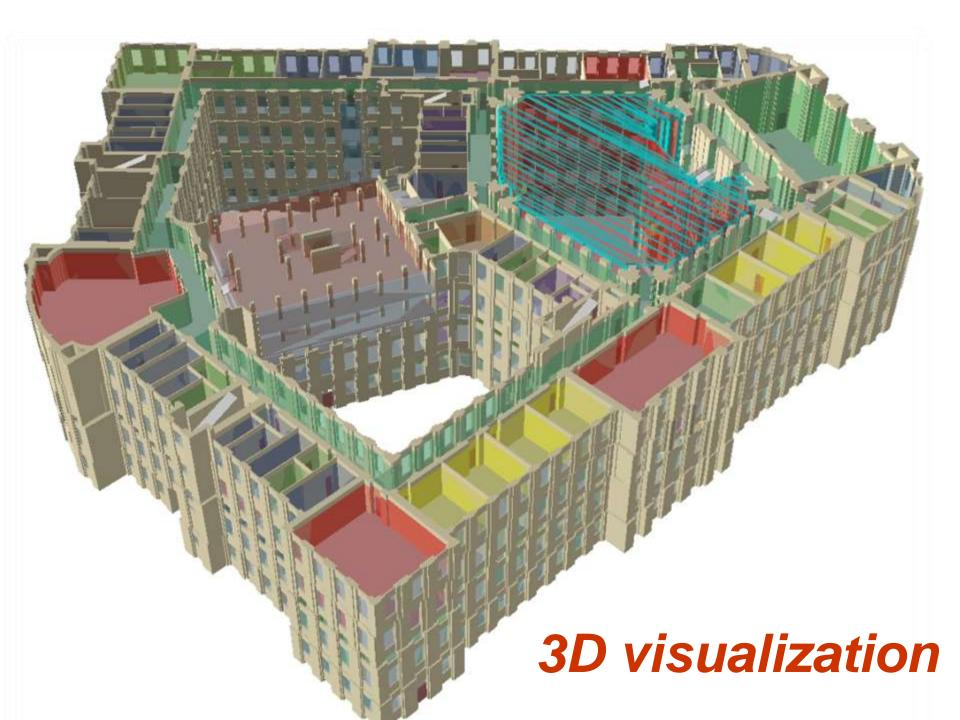
challenges in the era of big data

How to visualize the data?
How to analyze data?
How to use artificial intelligence and
VR/AR to process spatial data?
How to create simulation models and
digital twins?

3D visualization







spatial data visualization in game engines



















holographic visualization



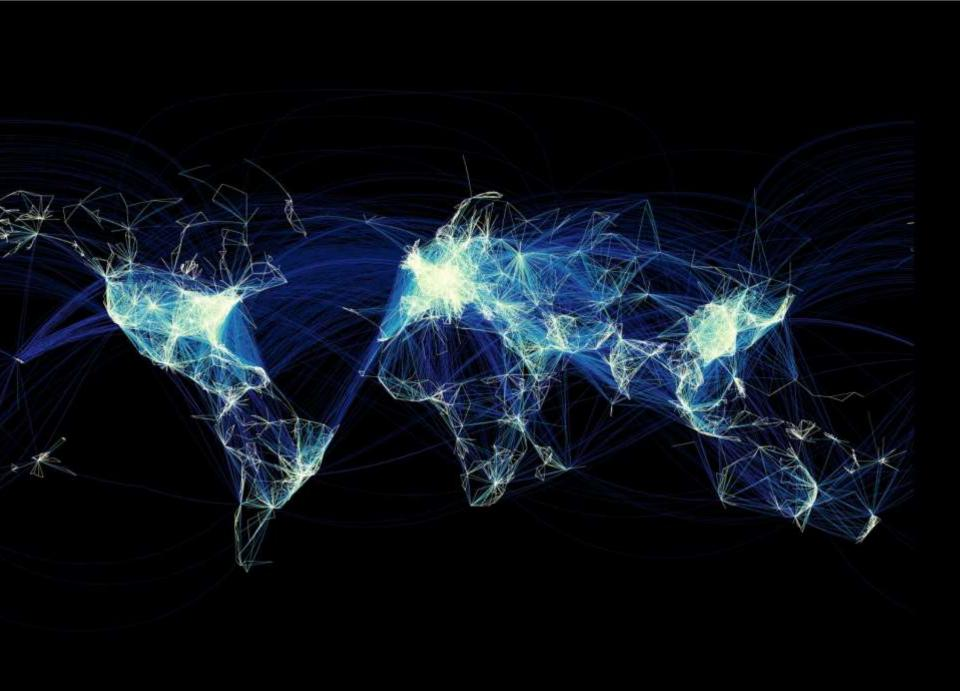













challenges in the era of big data

How to visualize the data?
How to analyze data?
How to use artificial intelligence and
VR/AR to process spatial data?
How to create simulation models and
digital twins?











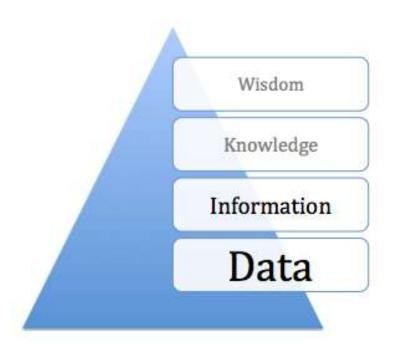






the paradox of the great civilization change consists in the fact that we have practically unlimited access to information and data and yet we are nearly unable to use it in any way


Manuel Castels "The Information Age"




Data is a new oil.

Models are the new gold...


Clive Humby

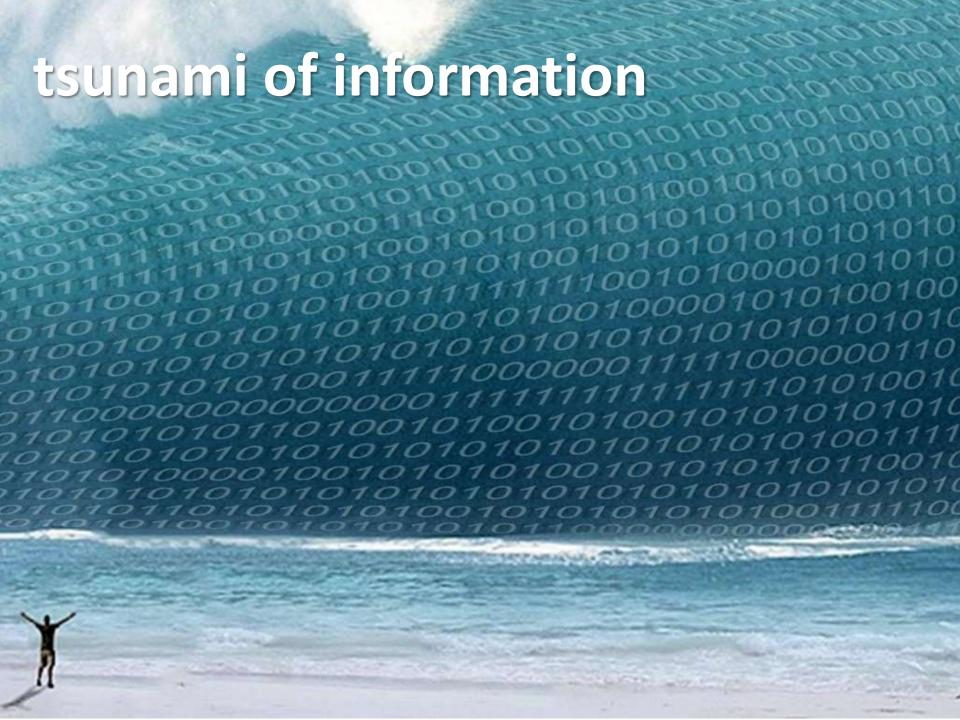


rrararararingo o o rarararara o rarara o rarararar rada _{ma}o riranderar rango rararararar a rararar o rarar ra Por o rarar rango rarar o rarar o rarar o rarar rada rango rarar rango rarar rango rarar rango rarar rango ra Do rigio rarringo rango rarar rango ra



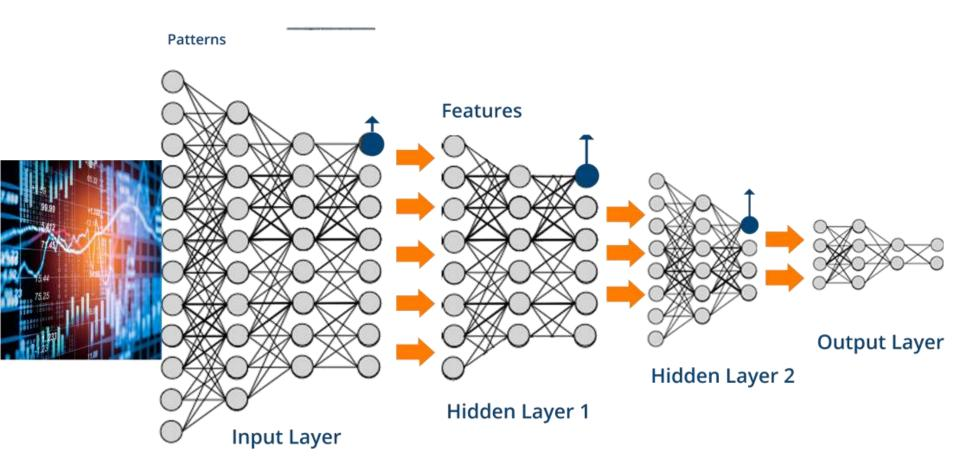
Data is the oil that fuels A.I.







neural network











GOALS

- development of a methodology for time-space analysis of simulations of the development of various types of epidemics (including COVID-19) enabling the construction of a decision support system for social distancing
- extraction of knowledge from source data by building simulation models using: (i) multi-agent modeling, (ii) deep learning, (iii) Monte Carlo simulations
- development of models and algorithms for optimizing social distancing recommendations and effective methods for geovisualization of pandemics



Development of an agent-based simulation model to enable time and space simulations of the spread of a pandemic

Agent-based models



- has personal characteristics (age range, gender)
- lives, works, heals, ... in a particular building
- shops, visits friends, museums, parks, ... according to the cycle of the day/week
- specific state on COVID-19: (SEAIRPD)
- transitions between states:
- S->E: when contacting people in states A, I, P
- E->A / E->I: draw after incubation period σ
- A->R, I->R, P->R: after recovery period γA, γI, γP
- I->P: recognition with probability εΙ
- I->D, P->D: death with probability dl, dP

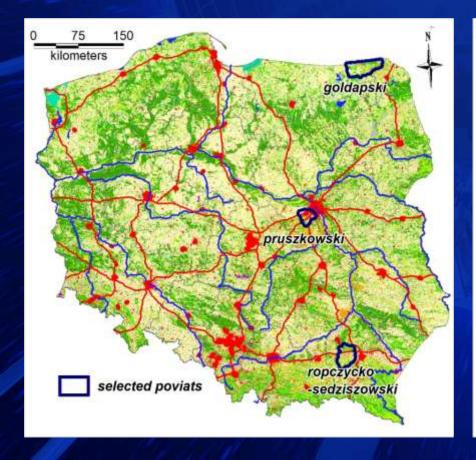
^{*} Trivedi, Ashutosh & Sreenivas, Nanda & Rao, Shrisha. (2020). Modeling the Spread and Control of COVID-19

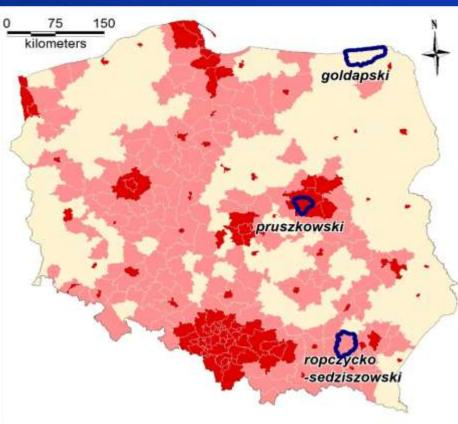
^{**} Volpatto, Diego Tavares, et al. "Spreading of COVID-19 in Brazil: Impacts and uncertainties in social distancing strategies." medRxiv (2020))

Selected parameters of the model

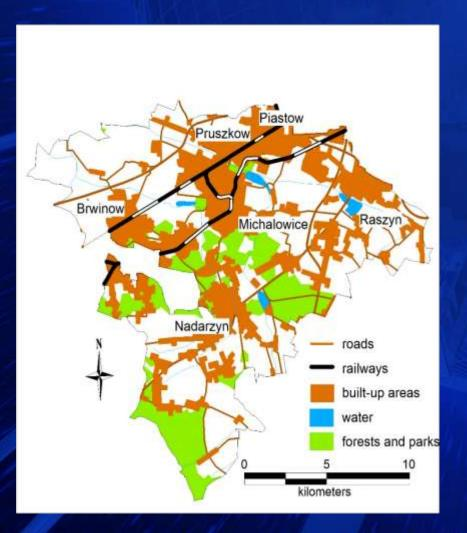
- β Infectivity coefficient on contact with a symptomatic infected person (0.00026)
- μ Coefficient of infectivity on contact with an asymptomatic infected person (0.00026)
- σ Disease incubation period ~U(4.5, 5.8) days
- ρ Percentage of asymptomatic infected (80%)
- εl Recognition rate of hospitalized individuals (0.5)
- γA Recovery period of asymptomatic infected ~U(10, 14) days
- γI Recovery period of symptomatically infected ~U(10, 14) days
- γP Recovery period of hospitalized patients ~U(10, 14) days
- dl Mortality rate of hospitalized patients (0.01356770)
- dP- Mortality rate of those with symptoms of infection (0.0041681711)
- time from infection to death: ~U(3,14) days
- time/(distribution) of diagnosis: ~U(1,3) days

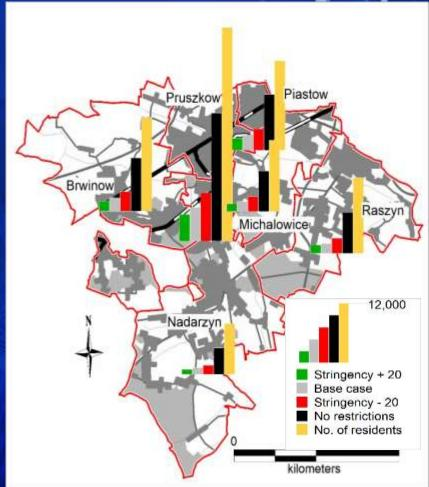
Research areas



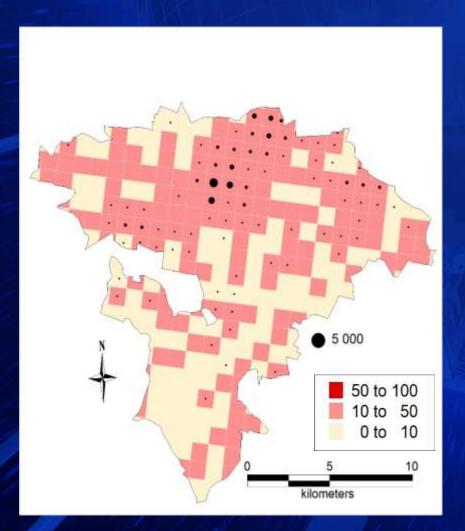


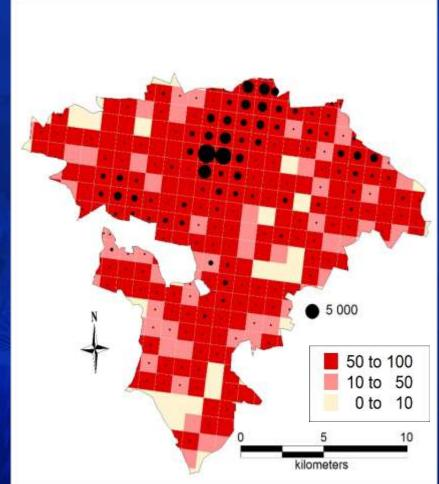
Results





Results





INSPIRATION

to be imprecisely right is better than to be precisely wrong




THE INFORMATION AGE: ECONOMY, SOCIETY AND CULTURE

THE RISE OF THE



Manuel Castells

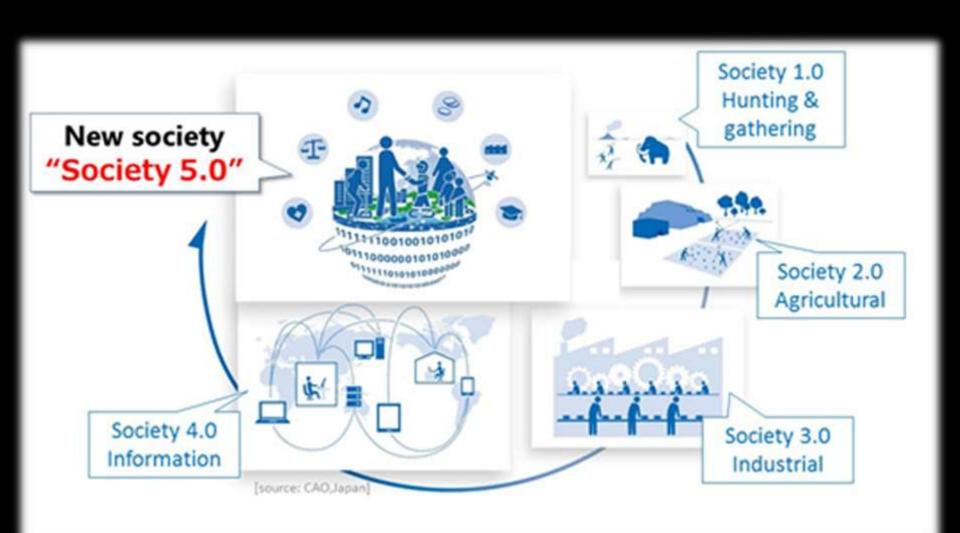




(geo)information society

A society that makes extensive use of geo-information obtained through widely available geo-information infrastructure services

Society 5.0



ASK yourself



ask not what your country can do for you – ask what you can do for your country

President John F. Kennedy, Inaugural Address

ask not what the world can do for you – ask how YOU can create the model of our world



THANK YOU FOR YOUR ATTENTION

Robert Olszewski

robert.olszewski@pw.edu.pl



XXVII FIG CONGRESS

11-15 SEPTEMBER 2022

CONGRESS 2022 Warsaw, Poland



Volunteering for the future – Geospatial excellence for a better living